Voter Registration Challenge Form

Colas first Paging? Yuhua first Paging ovote)	D middle Camas WA 98607 city / ZIP rpco985@hotmail.com email middle Camas WA 98607 city / ZIP
first ging? Yuhua first	middle Camas WA 98607 city / ZIP rpco985@hotmail.com email middle Camas WA 98607
Yuhua first	Camas WA 98607 city / ZIP rpco985@hotmail.com email middle Camas WA 98607
yuhua first	city / ZIP rpco985@hotmail.com email middle Camas WA 98607
Yuhua first	rpco985@hotmail.com email middle Camas WA 98607
Yuhua first	middle Camas WA 98607
Yuhua first	middle Camas WA 98607
Yuhua first	Camas WA 98607
first	Camas WA 98607
first	Camas WA 98607
	his or her rights restored due to mental incompetency
_	due to mental incompetency her voter registration. <i>Provide voter's actual residential address if know</i> i
address driknown	city / ZIP
	eclared ineligible to vote

Voter Challenge Summary: Yuhua Pan

VRDB Residential Address: 1306 E 1st Avenue, Camas WA 98607

Voter ID: 13060518

Secretary of State Voter Registration Database (VRDB): Yuhua Pan, the above-listed voter, is identified as living at residential address 1306 East 1st Avenue, Camas. No other mailing address is listed. Research support below indicates that she does not currently reside at the Camas address. See attached.

- 2. <u>Citizen Affidavit</u>: In discussion with Jean Mitchell, the next-door neighbor in the same building, Yuhua Pan and her husband, Shanjen Pan, moved back to Malysia in 2022, where they are originally from; the Mitchells are sending the Pan's mail to them in Malysia. The unit they own in Camas is currently vacant. <u>See attached</u>.
- 3. <u>Certified Mail Receipt</u>: A required attempt was made to contact Yuhua Pan at the registered residential address via a letter and a USPS certified mail receipt. Because the unit is empty, the envelope has not been delivered. <u>See attached</u>.
- 4. **Search People Free**: Website https://www.searchpeoplefree.com/ indicates that Yuhua Pan has a current address at 1306 East 1st Avenue, Camas. See attached.
- 5. <u>Cyber Background Checks</u>: Website https://www.cyberbackgroundchecks.com/ indicates that Yuhua Pan has a current address at 1306 East 1st Avenue, Camas. See attached.
- 6a. Clark County GIS Property Tax Records: Yuhua and Shanjen Pan own the property where Yuhua is registered to vote at 1306 East 1st Avenue, Camas. See attached.
- 6b. Clark County GIS Property Tax Records: Yuhua and Shanjen Pan also own another unit in the same townhouse complex which is currently rented, 1322 E 1st Avenue. See attached.
- 7. <u>Voter Registration Verification</u>: Website https://voteref.com/voters/ indicates Yuhua Pan is currently registered to vote at 1306 E 1st Avenue, Camas WA (Note: Yuhua has never voted where she currently registered to vote because she is likely a non-U.S. citizen, so U.S. citizenship must be validated.) See attached.



StateVoterID	FName	MName	LName	Name Suffix	_	Gender	Reg StNum	Reg StName	Reg StType	RegStPre Direction	RegCity	Reg State	RegZipCode	Precinct Code	Legislative District	MailCity	MailZip	Mail State	LastVoted
11876614	YUHUA		PAN		1966	F	1306	1ST	AVE	E	CAMAS	WA	98607	985	17				



CITIZEN AFFIDAVIT

On January 19, 2024, I spoke in person with <u>Jean Mitchell</u>
at the address1304 E 1st Avenue, Camas, WA 98607
who stated that this voter does not live here (voter & ID):
Shujen Pan (voter ID 11876693) & Yuhua Pan (voter ID 11876614) are the current owners
of 1306 E 1st Avenue, Camas WA 98607. Per the next-door neighbor, Jean Mitchell, the
Pan's resided there for a few years, however, they moved back to Malaysia in 2022 where
they were originally from, and their unit currently remains unoccupied. The Mitchells pick
up their mail and periodically send it to them in Malaysia. The Pan's were registered to
vote in Washington State, but have never voted. They also own property in Austin, Texas,
where they previously lived and currently own property; they never voted in Texas either.
They may only be green card holders and not American citizens.
I am over the age of eighteen years, I have personal knowledge of the facts described above, and I am competent to testify. I declare under penalty of perjury under the laws of the state of Washington that the foregoing is true and correct.
Declared this <u>25th</u> day of <u>January</u> , 2024, in the city of <u>Camas</u>
in Clark County, Washington.
Lauren D Colas
Print Full Name
Falolas
Signature (please sign in blue int)

688	U.S. Postal Service™ CERTIFIED MAIL® REC Domestic Mail Only	
M	For delivery information, visit our website	at www.usps.com®.
2 2	Certified Mail Fee # / / O	USE
407	P4.4U	0355
TOOO	Extra Services & Fees (check box, add fee as appropriate) Return Receipt (hardcopy) Return Receipt (electronic) Certified Mail Restricted Delivery Adult Signature Required Adult Signature Restricted Delivery	Postmark Here
1970	Postage \$0.68	AN 25 2024 01/25/2024
7027	Total Postage and Fees \$ Sent To Shanen ? Yuh Street and Apt. No., or PO Box No. 1306 E. 15 City, State, ZIP+4* Camas wa	na Pan Avenue
	PS Form 3800, April 2015 PSN 7530-02-000-9047	See Reverse for Instructions

Tracking Number:

70211970000140783688

Copy Schedule a Redelivery

Latest Update

We attempted to deliver your item at 1:38 pm on January 27, 2024 in CAMAS, WA 98607 and a notice was left because an authorized recipient was not available. You may arrange redelivery by using the Schedule a Redelivery feature on this page or may pick up the item at the Post Office indicated on the notice beginning January 29, 2024. If this item is unclaimed by February 11, 2024 then it will be returned to sender.

Get More Out of USPS Tracking:

USPS Tracking Plus®

Delivery Attempt: Action Needed

Notice Left (No Authorized Recipient Available)

CAMAS, WA 98607 January 27, 2024, 1:38 pm

In Transit to Next Facility

January 26, 2024

Arrived at USPS Facility

PORTLAND, OR 97215 January 25, 2024, 10:06 pm

Departed Post Office

CAMAS, WA 98607 January 25, 2024, 5:12 pm

USPS in possession of item

CAMAS, WA 98607 January 25, 2024, 4:40 pm





FREE

yuhua pan i...

Home address, vacation, business, rental and apartment property addresses for Yuhua

338 Jack London Ave, Alameda, CA 94501 -*Current*

1936 5th Ave, Oakland, CA 94606

401 Stargell Ave, APT 211, Alameda, CA 94501

801 Franklin St, APT 1233, Oakland, CA 94607

Home telephone number and mobile/wireless/cell phone numbers for Yuhua

(510) 213-0788 - (510) 238-8845

Current

Spouse, partner, mother, father, sister, brother and ex-spouse/partner for Yuhua

Yi Jiang Pan Anning Xu
Delun Pan Jian Jiang Pan

Friends, family, business associates and current/previous roommates for Yuhua

Zhijian Feng Mai Hua Kathy Z Fung Mai Hua

More Free Details ⇒

Yuhua Hua Pan in Camas, WA

Age 57 (1967 or 1966)

Home address, vacation, business, rental and apartment property addresses for Yuhua

1306 E 1st Ave, Camas, WA 98607 - Current

1322 E 1st Ave, Camas, WA 98607

1900 Steamboat Springs Cv, Austin, TX 78746

1741 Spyglass Dr, APT 102, Austin, TX 78746

7308 Edgewood Dr, Plano, TX 75025

Home telephone number and mobile/wireless/cell phone numbers for Yuhua

By continuing to use this site, you accept our use of cookies, Privacy and


Terms.





FREE

yuhua pan i...



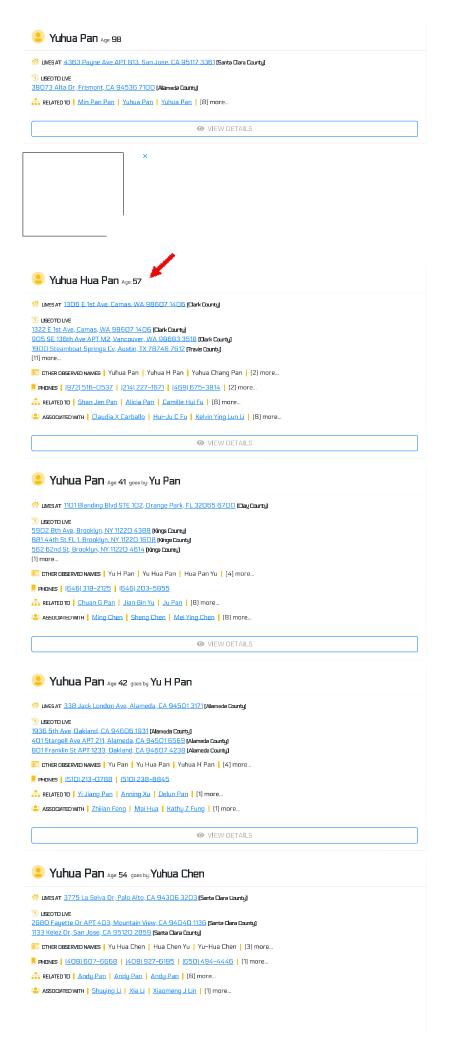
Public Reco Yuhua <i>- Sp</i> Pan		by TruthFind	ler.com
Yuhua G Pan	Age 57	Bellevue, WA	View Detai ⇒
Yuhua Pan	Age 57	Camas, WA	View Detai ⇒
Yuhua Pan		East Hanover, NJ	View Detai

By continuing to use this site, you accept our use of cookies, Privacy and

Terms.









PROPERTY INFORMATION CENTER

Property Identification Number: 89846128 MapsOnline Fact Sheet Property Identification Number: 89840128 Mapsonifie Fact: Property Type: Real Property Status: Active
Site Address: 1306 E 1ST AVE, CAMAS, WA 98607 (Situs Addresses)
Abbreviated Description: THREE RIVERS LOT 4 SUB 2000

Tax Status: Regular

Property Owner PAN SHANJEN & PAN YUH	UA	Owner Mailing Address 1306 E 1ST AVE CAMAS WA, 98607		Property Site Address 1306 E 1ST AVE, CAMAS, WA 98607 Google Maps Street View	
Administrative Data	Info	Electoral Data		Assessment Data Info	
Jurisdiction	Camas	Board of County Councilors District	4	2023 Values for 2024 Taxes	
Land Use Planning	Gamas	Camas Council Ward	1	2023 Values for 2024 Taxes	
Comprehensive Plan		CPU Commissioner District	2	Market Value as of January 1,	2023
Designation	MFH	Election Precinct	985	Land Value	\$152,000.00
Comprehensive Plan		Legislative District	17	Building Value	\$142,827.00
Overlay(s)	none	Library District	Camas Public Library	Total Property	\$294,827.00
Urban Growth Area	Camas	Port District	Camas Port District 1	local responsy	\$25 1,027 1 00
Zoning Designation - Codes	Multifamily Residential-18 (R-18)	School District Board Director District	Director District 1	Taxable Value <u>Info</u>	+204 027 00
Zoning Overlay(s)	none	Sewer Board District	Camas	Total	\$294,827.00
Miscellaneous	none	State Weed Board District	2		
Census Tract	415.00			2022 Values for 2023 Taxes	
Drainage District	n/a	Land Data		Market Value as of January 1,	2022
Neighborhood	n/a	Approximate Area Info	1,823 sq. ft.		
Park District	n/a		0.04 acres	Land Value	\$152,000 . 00
Public Safety	Tiy d	Clark County Road Atlas	Page 3	Building Value	\$186,843.00
Burning Allowed	No	DOR Land Use Code Info	11	Total Property	\$338,843.00
	Camas Washougal Fire	Section-Township-Range	NW 1/4,S12,T1N,R3E	Taxable Value <u>Info</u>	
EMS Response Area Fire District		· J	<u> </u>		+220 042 00
Increased Wildfire	Camas	Subdivision	THREE RIVERS	Total	\$338,843.00
Danger Area	No	Survey	No Records		
Police Jurisdiction	Camas Police Dept				
Schools		Sales History		General	
School District Name	Camas	Date of Sale	01/23/2018	Assessor Neighborhood	128
Elementary School Attendance Area	Helen Baller	Document Type	D-SWD	Re-valuation Cycle Notice of Value	5 2023
Middle School	12	Document Number	770006	Notice of Value	2022
Attendance Area	Liberty	Excise Number	779096		2021
High School Attendance Area	Camas	Sale Amount	\$245,000.00		<u>2020</u> <u>2019</u>
Transportation		Date of Sale	07/26/2007		2018
C-TRAN Public		Document Type	07/20/2007 DEED		<u>2017</u>
Transportation	Yes		DEED	Property assessment value is valid as of the da	te printed on the linked notice
Benefit Area		Document Number		of value. The notice of value will not reflect and that occurred after the notice mail date. Please	y updates to property value
Traffic Impact Fee	Camas	Excise Number	614110	you have a question about your assessed value	9.
(TIF) District Transportation	405	Sale Amount	\$193,000.00		
Analysis Zone	403	Data of Cala	00/00/2004		
Utilities		Date of Sale	08/09/2004		
CPU Lighting Utility	n/a	Document Type	DEED		
District		Document Number			
Last Street Sweeping	n/a	Excise Number	549228		
Sewer District	Camas	Sale Amount	\$137,400.00		
Waste Collection Provider	n/a				
Waste Collection Day	No Data	Date of Sale	03/08/2004		
Water District	Camas	Document Type	TRST		
Th	ne water service provider may be different from	Document Number			
th pa	e indicated water district, Please contact the arcel's jurisdiction if you need to know the	Excise Number	537574		
	ater service provider.	Sale Amount	\$136,973.00		
		Date of Sale	07/06/2001		
		Document Type	07/06/2001 DEED		
		,,	DEED		
		Document Number			
		Excise Number	483403		
		Sale Amount	\$124,900.00	1	

If you have questions concerning the data on this page, please contact the Clark County Assessor's Office. Main Phone: (564) 397-2391, Email: assessor@clark.wa.gov

Disclaimer: Clark County does not warrant the accuracy, reliability or timeliness of any information in this system, and shall not be held liable for losses caused by using this information. Portions of this information may not be current or accurate. Any person or entity who relies on any information obtained from this system, does so at their own risk. RCW 42.56.070(8) prohibits releasing and/or using lists of individuals gathered from this site for commercial purposes. [Full Disclaimer]

1/30/24, 8:51 AM Clark County, WA. GIS



PROPERTY INFORMATION CENTER

Account Summary

Property Identification Number: 89846144 MapsOnline Fact Sheet

Property Type: Real Property Status: Active

Site Address: 1322 E 1ST AVE, CAMAS, WA 98607 (Situs Addresses)

Abbreviated Description: THREE RIVERS LOT 12 SUB 2000

Tax Status: Regular

Property Owner PAN SHANJEN & PA	N YUHUA	Owner Mailing Address 1306 E 1ST AVE CAMAS WA , 98607	•	Property Site Addres 1322 E 1ST AVE, CAMA Google Maps Street \	S, WA 98607
Administrative	Data	Electoral Data		Assessment Data	Info
<u>Info</u>		Board of County	4	2023 Values for 202	4 Taxes
Jurisdiction	Camas	Councilors District	4		
Land Use Plannin	ıg	Camas Council Ward	1	Market Value as of	f January 1,
Comprehensive		CPU Commissioner	2	2023	
Plan	MFH	District		Land Value	\$152,000.00
Designation		Election Precinct	985	Building Value	\$143,971.00
Comprehensive Plan Overlay(s)	none	Legislative District	17	Total Property	\$295,971.00
Urban Growth		Library District	Camas Public	Tayabla Value Info	
Area	Camas	Dout District	Library	Taxable Value <u>Info</u>	-
Zoning	Multifamily	Port District	Camas Port District 1	Total	\$295,971.00
Designation -	Residential-18	School District Board	Director		
<u>Codes</u>	(R-18)	Director District	District 1	2022 Values for 202	3 Taxes
Zoning	none	Sewer Board District	Camas	Market Value as of	i lamuawi 1
Overlay(s)		State Weed Board	2	Market Value as of 2022	January 1,
Miscellaneous	445.00	District	2	Land Value	\$152,000.00
Census Tract	415.00				
Drainage District	n/a	Land Data		Building Value	\$188,344.00
Neighborhood	n/a	Approximate Area Info		Total Property	\$340,344.00
Park District	n/a		0.04 acres	Taxable Value Info	
Public Safety	n, a	Clark County Road Atlas	Page 3	Total	\$340,344.00
Burning Allowed	No	DOR Land Use Code	11	Total	φ3 10,3 11.00
EMS Response	Camas	Info	11		
Area	Washougal Fire	Section-Township-Range	NW		
Fire District	Camas		1/4,S12,T1N,R3E	General	
Increased			PDF	Assessor Neighborhood	128
Wildfire Danger	No	Subdivision	THREE RIVERS	Re-valuation Cycle	5
Area		Survey	No Records	Notice of Value	2023
Police	Camas Police				2022
Jurisdiction	Dept	Sales History			<u>2021</u>
Schools		Date of Sale	03/14/2018		2020 2019
School District Name	Camas	Document Type	D-SWD		<u>2015</u> 2018
Elementary		Document Number			2017
School	5.11	Excise Number	781613	Duran auto a casa a cas	
Attendance Area	Helen Baller	Sale Amount	\$212,000.00	Property assessment value is date printed on the linked no notice of value will not reflect property value that accurred	otice of value. The ct any updates to
Middle School		Data of Cal	07/12/2001	property value that occurred mail date. Please contact the	Assessor's office
Attendance	Liberty	Date of Sale	07/13/2004	if you have a question about value.	your assessed
Area		Document Type	DEED		

/30/24, 8:51 AM			Clark County, WA. GIS
High School		Document Number	
Attendance Area	Camas	Excise Number	546127
Transportation		Sale Amount	\$132,000.00
C-TRAN Public			
Transportation	Yes	Date of Sale	10/26/2000
Benefit Area		Document Type	D-QCD
Traffic Impact Fee (TIF)	Camas	Document Number	
District	Cumas	Excise Number	473014
Transportation Analysis Zone	405	Sale Amount	\$0.00
Utilities		Date of Sale	05/17/1999
CPU Lighting Utility District	n/a	Document Type	D-QCD
Last Street		Document Number	
Sweeping	n/a	Excise Number	447557
Sewer District	Camas	Sale Amount	\$0.00
Waste Collection	n/a		
Provider	,	Date of Sale	05/17/1999
Waste	No Data	Document Type	DEED
Collection Day		Document Number	
Water District	Camas The water service	Excise Number	447558
	provider may be different from the indicated water district. Please	Sale Amount	\$129,900.00
	contact the parcel's jurisdiction if you need to know the water service provider.		

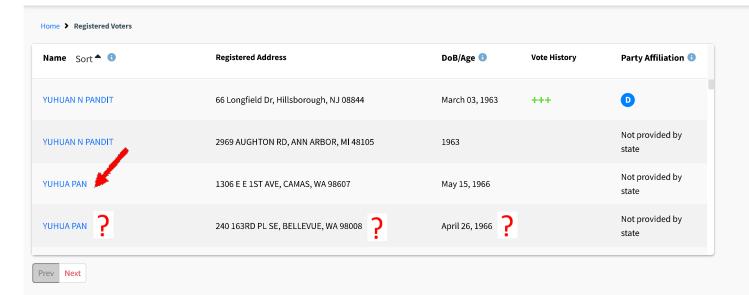
If you have questions concerning the data on this page, please contact the Clark County Assessor's Office. Main Phone: (564) 397-2391, Email: assessor@clark.wa.gov

Disclaimer: Clark County does not warrant the accuracy, reliability or timeliness of any information in this system, and shall not be held liable for losses caused by using this information. Portions of this information may not be current or accurate. Any person or entity who relies on any information obtained from this system, does so at their own risk. RCW 42.56.070(8) prohibits releasing and/or using lists of individuals gathered from this site for commercial purposes. [Full Disclaimer]





Login



Voter Reference Foundation LLC™ is a subsidiary of Restoration Action, Inc.®, a 501(c)(4) nonprofit social welfare organization.

All rights reserved.

About Contact Press Releases Glossary Privacy Policy Terms of Service